AUTOMATED DRIVING

AN INFRASTRUCTURE PROVIDER'S PERSPECTIVE

ASFINAG

GUTE FAHRT, ÖSTERREICH!

HADRIAN final event Graz, 9th May 2023

"Automated driving"

What do you think of first?

Car, truck, vehicle,...









Infrastructure

INFRASTRUCTURE ENLARGES THE DIGITAL HORIZON OF VEHICLES AND SUPPORTS AD DECISION MAKING

(= |SAD, INFRASTRUCTURE SUPPORT FOR AUTOMATED DRIVING)

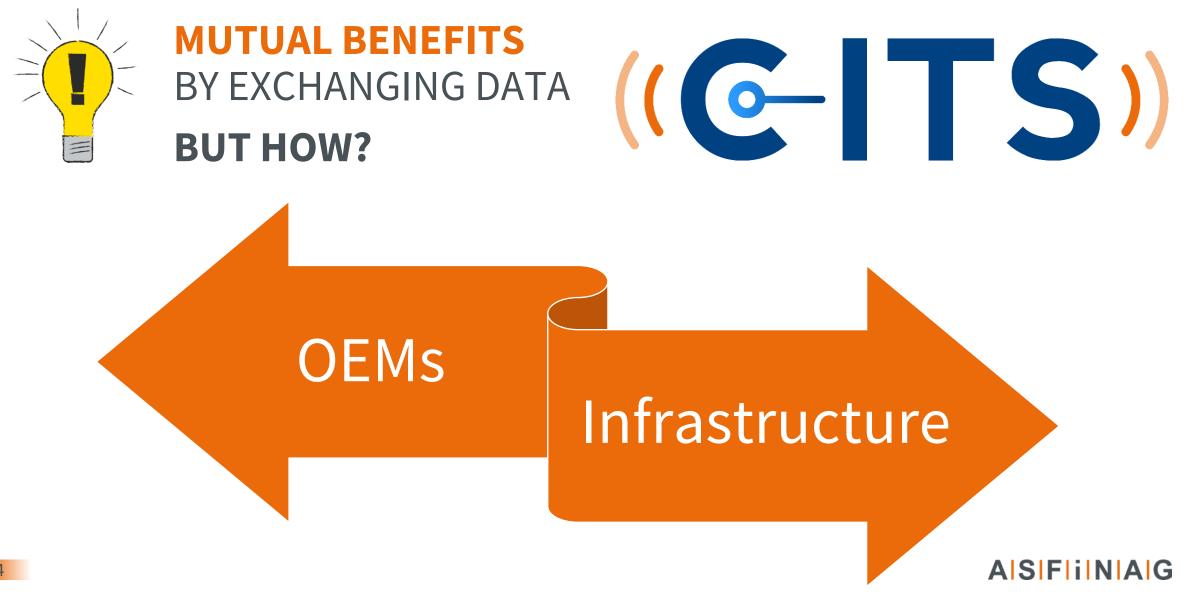
- INTELLIGENT SPEED ADVISORY
- COLLECTIVE PERCEPTION
- ROAD CONDITION INFORMATION

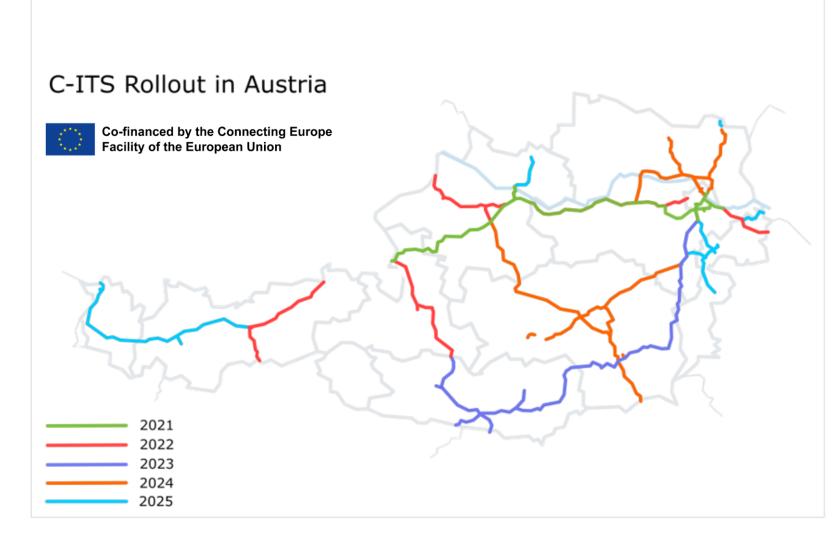


AISIFIINIAIG

• Environmental sensors

- Traffic flow sensors
- Traffic density detection
- Vehicle counting
- Object recognition
- •







Yunex RSU 2X

• 525 C-ITS units in total on Austrian motorway network

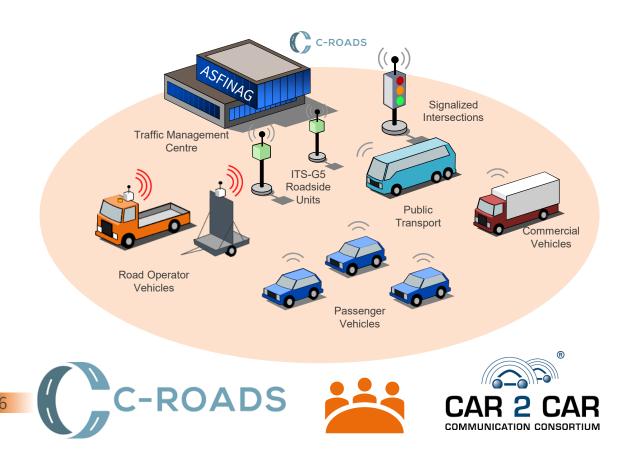
• on average ~4 km

 Currently ~250 installed (A1, A12, A13, A10, A8, A7, Vienna region)

AISIFIINIAIG

WHY ARE WE DOING ((C-ITS))?

BECAUSE IT ENABLES A **DIRECT** BI-DIRECTIONAL CHANNEL BETWEEN ROAD INFRASTUCTURE AND VEHICLES





C-ITS units as part of ASFINAG's infrastructure



Co-financed by the Connecting Europe Facility of the European Union



HADRIAN FINAL EVENT KEY NOTE ASFINAG WHY ARE WE DOING (C-ITS)?



Optimize traffic flow

Support automated driving



HADRIAN FINAL EVENTKEY NOTE ASFINAGWHY ARE WE DOING ((C-ITS)) ?





Increase road safety

Optimize traffic flow

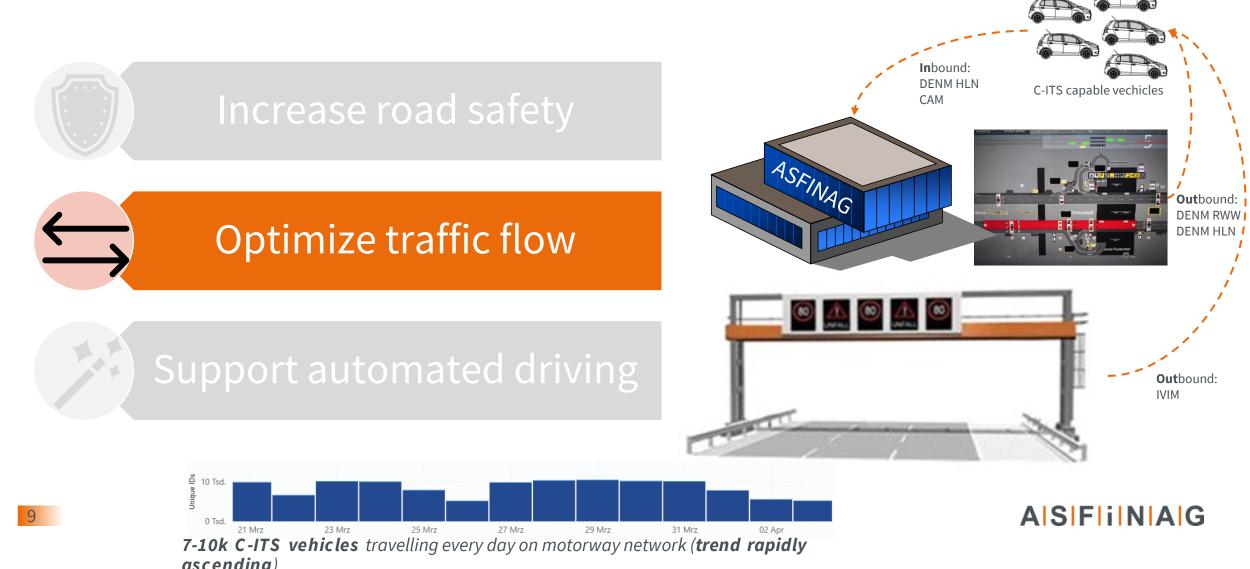
Support automated driving



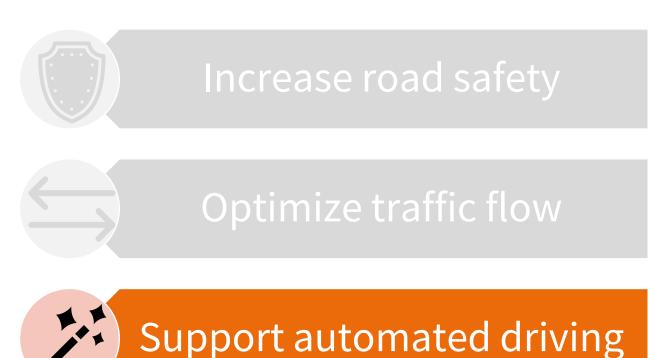
C-ITS Roadworks Warning in VW ID.3

AISIFIINIAG Grafik z.T. erstellt mit C2C-CC Illustration Toolkit © Car2Car Communication Consortium

HADRIAN FINAL EVENT | KEY NOTE ASFINAG WHY ARE WE DOING ((C-ITS))?



HADRIAN FINAL EVENT KEY NOTE ASFINAG WHY ARE WE DOING (C-ITS)?



AVG "Automated Vehicle Guidance" based on IVIM v2

Use Cases C-ITS for Automated Driving

UC01: SAE level clearance for automated vehicles

UC02: Platoon support information for automated vehicles

UC03: Situation based distance gap for automated vehicles

UC04: Vehicle type and lane specific speed limit for automated vehicles

UC05: Vehicle type and lane specific speed recommendation for automated vehicles

UC06: Contextual emergency corridor information

UC07: Collective perception of objects on the road

UC08: Information about ITS-G5 equipped objects and persons on the road

UC09: Traffic situation awareness based on CAM

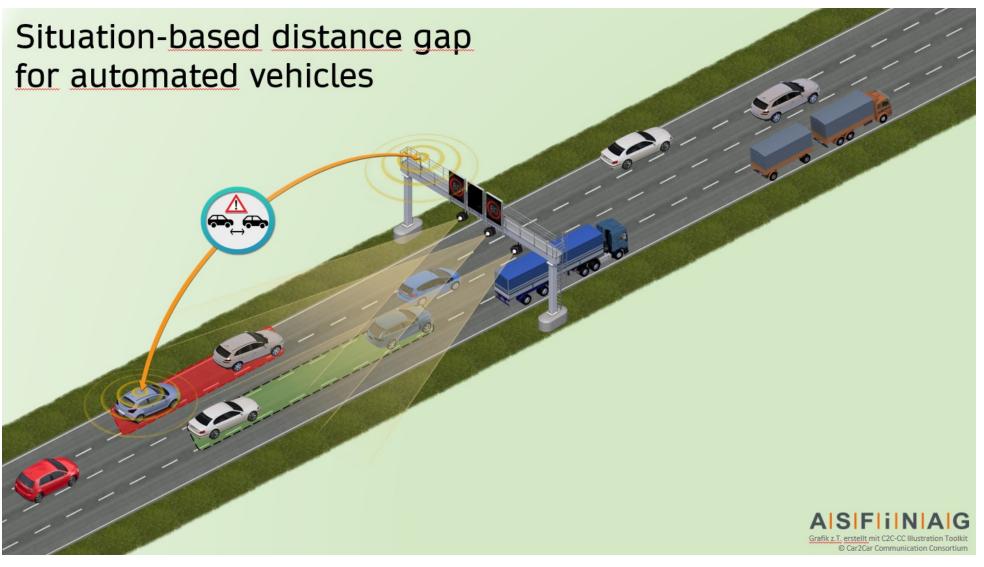
UC10: Long term road works warning

UC11: GNSS correction data

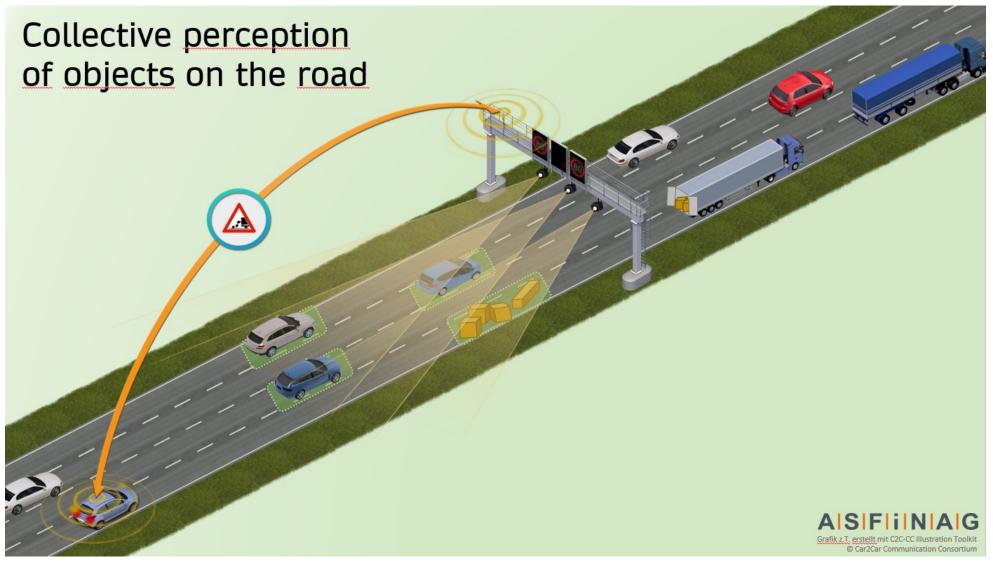
Source: ECo-AT Extended Release 4.0



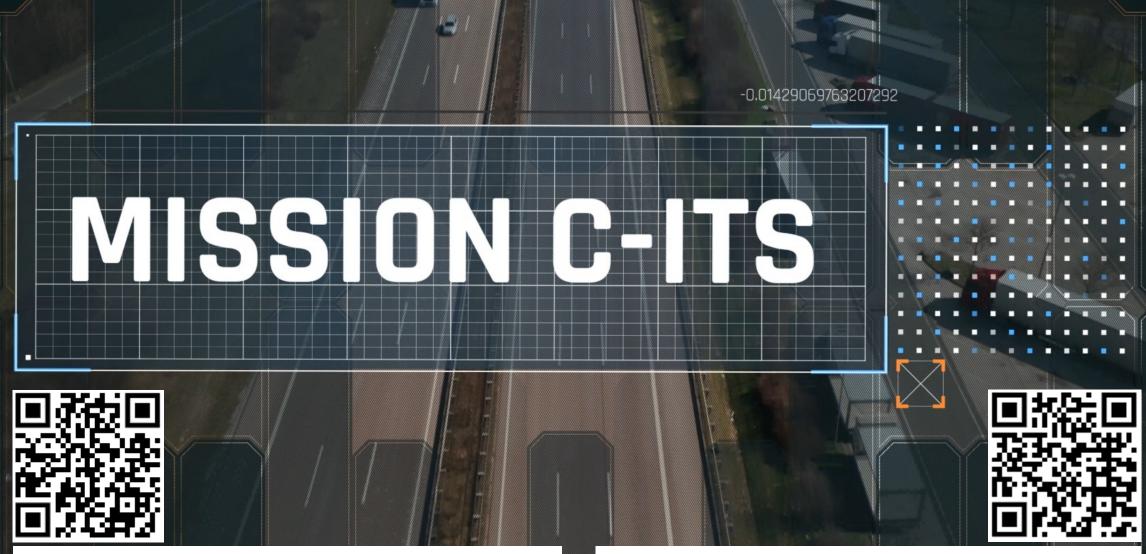
currently piloting. Coming 2024/2025











English: https://www.youtube.com/watch?v=BuV3K9LJklw

German: <u>https://www.youtube.com/watch?v=oc9St4SYoqI</u>

MMag. Patrick Wunderl

Service Manager C-ITS

patrick.wunderl@asfinag.at

asfinag.at X in k[™] f Y Ø ▷ ∞

